





3 DAYS OF THE KEMPEN BULLETIN 3

Dear orienteering friends,

The 'Kempische Oriëntatielopers' wish you a warm welcome to the 'Three Days of the Kempen'. It is the fourteenth time in the club's history that we can organize this multi-day competition. Initially this happened every two years, but since the early nineties, three Flemish clubs alternately organize a multi-day orienteering competition. Normally this edition was planned in 2021, but due to the Corona pandemic it was shifted by a year. For this edition, we return to the military site of Kamp Beverlo. We use the same location as in 2009.

We are very grateful that we could count on the cooperation of the Belgian Defence in general and of the commander of Kamp Beverlo in particular. Also, a special word of thanks to 'Sport Vlaanderen' and 'Agentschap voor Natuur en Bos'.

On behalf of the organizing committee and in my personal name, I wish everyone a pleasant stay in the province of Limburg. I also wish you a lot of orienteering fun and hope that this competition will take place in an atmosphere of fair play and friendship

Luc Heuninckx, president KOL

LOCATION

The CC is located at Hoeve Colette at the end of Fortstraat, on the military terrain of Leopoldsburg.

Signposted from the Leopoldsburg – Hechtel road, N 73 (near the Museum kamp van Beverlo)

Car park > CC : 100 to 400 m

The CC will be open on August 13th from noon (12 PM).

RACES

Day 1: middle distance; first start: 14.00 h (2 PM) Day 2: long distance; first start: 10.00 h (10 AM) Day 3: long distance; first start: 10.00 h (10 AM)

TO THE START

Day 1: 950 m; scale of the map: 1/7500 Day 2: 300 m; scale of the map: 1/7500 Day 3: 600 m; scale of the map: 1/7500

FINISH AND REGISTRATION

In the surroundings of the CC.

All participants will receive a bib number. The club representative should collect them at the event centre before the start of the first race.

SPORTident will be used, SI AIR will **NOT** be activated.

START TIMES

The entry list, start times and results will be available via www.helga-o.com

CHILDREN-O

Every day, a small course for small children is provided.

Entrance fee: 1€







Kantoor Van Erum Nicolaylaan 15 3970 Leopoldsburg telefoon : 011/401957 fax : 011/401604

TERRAIN

Day 1: mostly varied forested terrain with lots of details. Only the longer courses will have to cross an open area.

Day 2: varied terrain: alternately forest, semi-open and open terrain. Lots of trails and mostly completely flat. Sandy surface.

Day 3: initially and at the end forested terrain. A large part with an extensive old trench network. The longer courses will pass through an open terrain.

REGISTER ON-SITE

On the spot, you can only register for the SD, LD, SE and LE courses.

PRIZE GIVING CEREMONY

The first three contestants from each category will receive a prize after day 3. Everyone who participated in the course H/D -10 and -10B will also receive a prize.

CATERING

Drinks and sandwiches will be available every day.

ATTENTION!

On the terrain there may still be remains of ammunition or practice ammunition. Leave these be and don't touch them. Be sure to warn children!

In some places there are recent traces of military exercises and forest management works. These tracks were NOT drawn on the map.

ACCOMMODATION

- B & B De Kroonhoeve on 1500 m of the CC. www.kroonhoeve.be
- Hotel Au Prince Royal on 2500 m of the CC. www.au-princer-oyal.be
- www.toerismelimburg.be

SPECIAL SYMBOLS

Big military shooting pits are drawn as: V (symbol 112.000) Small pits are drawn as broken ground (symbol 113.002)



Sandy ground

A & A

Broken ground

Despite the drought of recent weeks, the vegetation has grown enormously and the visibility is not always as indicated on the map. Especially during day 2 you should take care in areas with a lot of undergrowth (ferns).

If it does not rain in the coming days, all swamps will be 100% dry.

MEDICAL INTERVENTION

- Emergency number: 112

Medical service BERINGEN

Hospitaalstraat 27, 3582 Beringen

Telephone: 0032/11 715650

WATER SUPPLY DURING THE COMPETITION

Dag 1: only at the finish

Dag 2: 1 water supply point in the terrain and 1 at the finish

Dag 3: 1 water supply point in the terrain for the courses 1, 2, 3, 4 and LD. For the other courses, orienteers should provide their own drinks, if necessary.

JURY

- Quentin Gillet (CO Liège)
- Patrick Wallaert (OMEGA)
- Anne Heikoop (Netherlands)

FIRE PREVENTION

Smoking is strictly prohibited on the military grounds. No fires are allowed and barbecuing is also prohibited. Please respect these rules.

Race information DAY 1 - 13/08/2022

BOX	CLASSES	Scale	Distance	Controls
1	HE	1/7500	7130 m	24
2	H21, H35	1/7500	6680 m	21
3	H-20, H40, DE	1/7500	6340 m	22
4	H-18, H45	1/7500	5540 m	19
5	H50, HB, D21, D35	1/7500	5200 m	21
6	H55, D40, D-20	1/7500	5000 m	19
7	H60, H-16, D-18	1/7500	4510 m	20
8	D45, D50, D-16	1/7500	4500 m	17
9	H65, H-14, D55	1/7500	3940 m	18
10	H70, D60, D-14, DB	1/7500	3390 m	15
11	H75, D65	1/7500	2810 m	13
12	H80, H85, D70, D75	1/7500	2570 m	13
13	H-12, D-12	1/7500	2400 m	12
14	H/D-10, H/D-10B	1/7500	2270 m	10
15	SE	1/7500	3520 m	14
16	SD	1/7500	4070 m	16
17	LE	1/7500	4520 m	16
18	LD	1/7500	6570 m	21

Free start from 14.00 h (2 PM) for:

- H/D-10
- H/D-10 B
- SE, SD, LE, LD

SIAC is **NOT** activated.

Control descriptions will be on the map and also available at the start.

Race information DAY 2 - 14/08/2022

BOX	CLASSES	Scale	Distance	Controls
1	HE	1/7500	10060 m	30
2	H21, H35	1/7500	9290 m	27
3	H-20, H40, DE	1/7500	8360 m	26
4	H-18, H45	1/7500	7250 m	25
5	H50, HB, D21, D35	1/7500	6870 m	24
6	H55, D40, D-20	1/7500	6190 m	23
7	H60, H-16, D-18	1/7500	5520 m	20
8	D45, D50, D-16	1/7500	5330 m	20
9	H65, H-14, D55	1/7500	4560 m	16
10	H70, D60, D-14, DB	1/7500	4000 m	16
11	H75, D65	1/7500	3640 m	14
12	H80, H85, D70, D75	1/7500	3320 m	14
13	H-12, D-12	1/7500	2280 m	11
14	H/D-10, H/D-10B	1/7500	2240 m	10
15	SE	1/7500	3980 m	14
16	SD	1/7500	4390 m	16
17	LE	1/7500	6630 m	17
18	LD	1/7500	7260 m	23

Free start from 10.00 h (10 AM) for:

- H/D-10
- H/D-10 B
- SE, SD, LE, LD

SIAC is **NOT** activated.

Control descriptions will be on the map and also available at the start.

Race information DAY 3 - 15/08/2022

BOX	CLASSES	Scale	Distance	Controls
1	HE	1/7500	9830 m	27
2	H21, H35	1/7500	8250 m	24
3	H-20, H40, DE	1/7500	7740 m	23
4	H-18, H45	1/7500	7160 m	24
5	H50, HB, D21, D35	1/7500	6990 m	23
6	H55, D40, D-20	1/7500	6350 m	21
7	H60, H-16, D-18	1/7500	5580 m	20
8	D45, D50, D-16	1/7500	4960 m	20
9	H65, H-14, D55	1/7500	4830 m	18
10	H70, D60, D-14, DB	1/7500	4090 m	16
11	H75, D65	1/7500	3440 m	17
12	H80, H85, D70, D75	1/7500	3010 m	14
13	H-12, D-12	1/7500	2530 m	13
14	H/D-10, H/D-10B	1/7500	2220 m	11
15	SE	1/7500	3870 m	15
16	SD	1/7500	4350 m	18
17	LE	1/7500	6040 m	21
18	LD	1/7500	7530 m	22

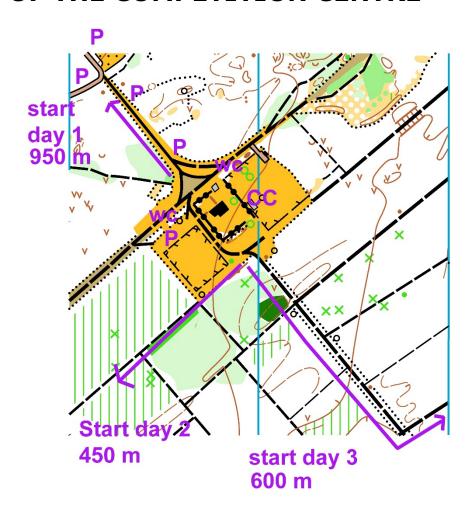
Free start from 10.00 h (10 AM) for:

- H/D-10
- H/D-10 B
- SE, SD, LE, LD

SIAC is **NOT** activated.

Control descriptions will be on the map and also available at the start.

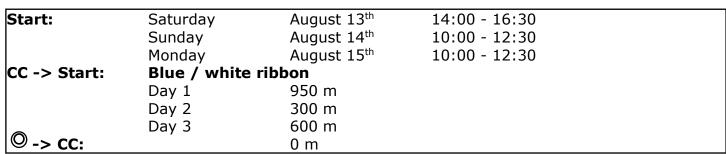
MAP OF THE COMPETITION CENTRE

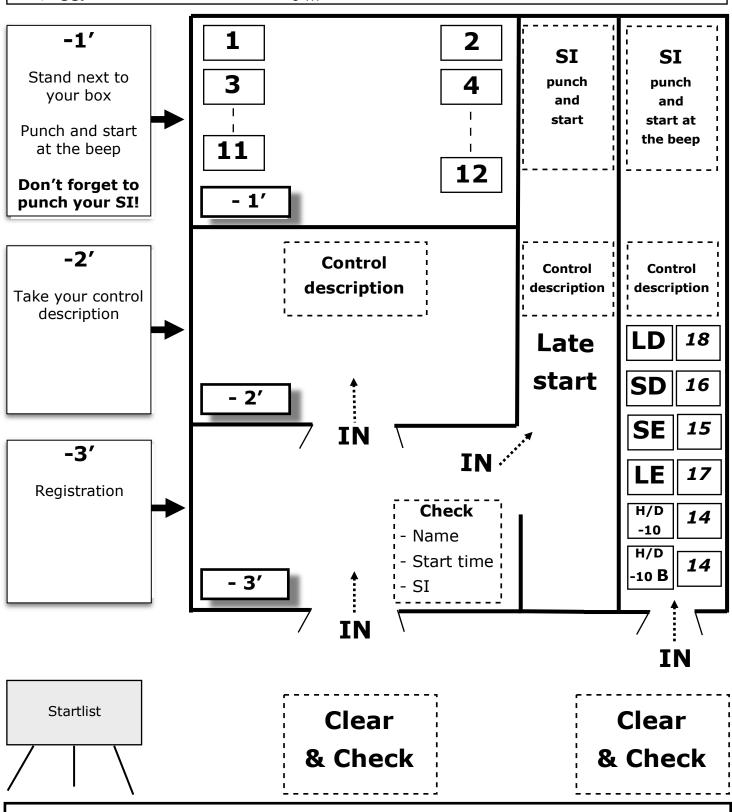






Start procedure





NO change of start times!